NEW CASTLE TOWNWIDE AREA FORM

Current Photographs

_			•	_		-
Iа	nı	6	nt.	(:n	nte	nte

Atkinson Street.	P3
Beach Hill Road	P9
Becker Lane	P14
Cape Road	P15
Colonial Lane	P21
Cranfield Street	P23
Davidson Street	P34
Elm Court	P35
Fellows Court	P38
Laurel Lane	P39
Locke Road	P46
Main Mast Circle	P46
Main Street	P48
Neals Lane	P71
Ocean Road	P73
Oliver Street	P74
Piscataqua Street	P81
Pit Lane	P91
Portsmouth Avenue	P92
Ritson Street	P106
River Road	P107
Riverview Road	P108
Salamander Lane	P111
Seabreeze Lane	P112
Shaw Circle	P113

Shore Lane	P115
Spring Hill Road	P116
Steamboat Lane	P119
Sullivan Lane	P121
Tarbell Lane	P121
Vennards Court	P122
Walbach Street	P125
Walton Road	P129
Wentworth Road	P137
Wild Rose Lane	P153

NEW CASTLE TOWNWIDE AREA FORM

Atkinson Street



Photo 1) 5 Atkinson Street Reference (file name): IMG 5340



Photo 2) 6 Atkinson Street Reference (file name): PIC_4507

Direction: E Date Taken: November 2019



Photo 3) 11 Atkinson Street Reference (file name): PIC_4447

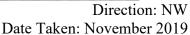




Photo 4) 14 Atkinson Street Reference (file name): PIC_4505

Direction: NE Date Taken: November 2019



Photo 5) 15-17 Atkinson Street Reference (file name): PIC 4448



Photo 6) 18 Atkinson Street Reference (file name): PIC_4505

Direction: NE Date Taken: November 2019



Photo 7) 22 Atkinson Street Reference (file name): PIC 4503



Photo 8) 28 Atkinson Street Reference (file name): PIC_4500

Direction: E Date Taken: November 2019

Direction: NW

Date Taken: November 2019

AREA FORM



Photo 9) 35 Atkinson Street Reference (file name): PIC_4568



Photo 10) 35 Atkinson Street – Boathouse, Shed Reference (file name): PIC_4572

NEW CASTLE TOWNWIDE AREA FORM



Photo 11) 40 Atkinson Street Reference (file name): PIC_4565

Direction: E
Date Taken: November 2019

Direction: SE

Date Taken: January 2020

AREA FORM

NEW CASTLE TOWNWIDE AREA FORM

Beach Hill Road



Photo 12) 5 Beach Hill Road Reference (file name): PIC_9657



Photo 13) 8 Beach Hill Road Reference (file name): PIC 5606

NEW CASTLE TOWNWIDE AREA FORM



Photo 14) 27 Beach Hill Road Reference (file name): PIC_9660



Photo 15) 30 Beach Hill Road Reference (file name): PIC_9671

Direction: SW Date Taken: March 2021

Date Taken: March 2021

NEW CASTLE TOWNWIDE AREA FORM



Photo 16) 37 Beach Hill Road Reference (file name): PIC_5581



Photo 17) 63 Beach Hill Road Reference (file name): PIC_5584

Direction: NE Date Taken: January 2020

Date Taken: January 2020



Photo 18) 76 Beach Hill Road Reference (file name): PIC_9670



Photo 19) 79 Beach Hill Road Reference (file name): PIC_9662

Direction: NW Date Taken: March 2021

Date Taken: March 2021

Direction: SE

Date Taken: March 2021

AREA FORM



Photo 20) 89 Beach Hill Road Reference (file name): PIC 5588



Photo 21) 98 Beach Hill Road Reference (file name): PIC_9666

Direction: NW

Date Taken: November 2019

AREA FORM

NEW CASTLE TOWNWIDE AREA FORM

Becker Lane



Photo 22) 11 Becker Lane Reference (file name): PIC 4535



Photo 23) 17 Becker Lane Reference (file name): PIC 4537

NEW CASTLE TOWNWIDE AREA FORM

Cape Road



Photo 24) 7 Cape Road Reference (file name): PIC_4779



Photo 25) 15 Cape Road Reference (file name): PIC 4780

Direction: W Date Taken: November 2019



Photo 26) 31-33 Cape Road Reference (file name): PIC_4782



Photo 27) 33 Cape Road – Barn Reference (file name): PIC_4789

Direction: SW Date Taken: November 2019



Photo 28) 32 Cape Road, Piscataqua Café Reference (file name): PIC 4800




Photo 29) View of Cape Road and Piscataqua Café across water from Shore Lane Direction: NW Reference (file name): PIC_5250 Date Taken: November 2019



Photo 30) 39 Cape Road Reference (file name): PIC_4785



Photo 31) 47 Cape Road Reference (file name): PIC_4791

Direction: SE Date Taken: November 2019

NEW CASTLE TOWNWIDE AREA FORM



Photo 32) 59 Cape Road Reference (file name): PIC_4790



Photo 33) 59 Cape Road – Garage Reference (file name): PIC_4792

Direction: S Date Taken: November 2019

Date Taken: November 2019

NEW CASTLE TOWNWIDE AREA FORM



Photo 34) 73 Cape Road Reference (file name): PIC_4793



Photo 35) 77 Cape Road Reference (file name): PIC_4795

Direction: SW Date Taken: November 2019

NEW CASTLE TOWNWIDE AREA FORM

Colonial Lane



Photo 36) 14 Colonial Lane Reference (file name): PIC 5526



Photo 37) 27 Colonial Lane Reference (file name): PIC 9742

Direction: NW Date Taken: March 2021

NEW CASTLE TOWNWIDE AREA FORM



Photo 38) 28 Colonial Lane Reference (file name): PIC_5520

Direction: W

Date Taken: January 2020

NEW CASTLE TOWNWIDE AREA FORM

Cranfield Street



Photo 39) 4 Cranfield Street Reference (file name): PIC 4493



Photo 40) 12 Cranfield Street Reference (file name): PIC 9585

Direction: NW Date Taken: March 2021

NEW CASTLE TOWNWIDE AREA FORM



Photo 41) 17 Cranfield Street Reference (file name): PIC_4474



Photo 42) Cranfield Street – Mortared stone wall and ledge Reference (file name): PIC_4475

Direction: S
Date Taken: November 2019

NEW CASTLE TOWNWIDE AREA FORM



Photo 43) 28 Cranfield Street Reference (file name): PIC_4487



Date Taken: November 2019



Photo 44) 29 Cranfield Street Reference (file name): PIC_4476

NEW CASTLE TOWNWIDE AREA FORM



Photo 45) 33 Cranfield Street Reference (file name): PIC_4477



Photo 46) 39 Cranfield Street Reference (file name): PIC 4479

Direction: SE Date Taken: November 2019

Date Taken: November 2019

NEW CASTLE TOWNWIDE AREA FORM



Photo 47) 58 Cranfield Street Reference (file name): PIC_4813



Photo 48) 63 Cranfield Street Reference (file name): PIC_4607

Direction: SE Date Taken: November 2019



Photo 49) 68 Cranfield Street Reference (file name): PIC_4809



Photo 50) 69 Cranfield Street Reference (file name): PIC_4609

Direction: S Date Taken: November 2019



Photo 51) 74 Cranfield Street Reference (file name): PIC 4806



Photo 52) 81 Cranfield Street Reference (file name): PIC_4612

Direction: SE Date Taken: November 2019

Direction: NW

AREA FORM



Photo 53) 90 Cranfield Street Reference (file name): PIC 4764



Photo 54) 91 Cranfield Street Reference (file name): PIC_4614

Direction: S Date Taken: November 2019



Photo 55) 98 Cranfield Street Reference (file name): PIC_4762



Photo 56) 106 Cranfield Street Reference (file name): PIC_4761

Direction: NW Date Taken: November 2019

NEW CASTLE TOWNWIDE AREA FORM



Photo 57) 117 Cranfield Street Reference (file name): PIC_4619



Photo 58) 141 Cranfield Street Reference (file name): PIC 4623

Direction: SE Date Taken: November 2019

Date Taken: November 2019

Direction: NW

AREA FORM



Photo 59) 144 Cranfield Street Reference (file name): PIC 4626



Photo 60) Looking east from Cape Road towards Cranfield Street between Piscataqua Street and River Road, showing rear elevations of houses and retaining walls, docks, and boathouses Direction: E Reference (file name): PIC_4726 Date Taken: November 2019

NEW CASTLE TOWNWIDE AREA FORM

Davidson Street



Photo 61) 131 Davidson Street Reference (file name): PIC_5839 Direction: S
Date Taken: January 2020

NEW CASTLE TOWNWIDE AREA FORM

Elm Court



Photo 62) 9 Elm Court Reference (file name): PIC 4463



Photo 63) 17 Elm Court Reference (file name): PIC 4464 Direction: SE Date Taken: November 2019

NEW CASTLE TOWNWIDE AREA FORM



Photo 64) 17 Elm Court – Boathouse Reference (file name): PIC 4466



Photo 65) 20 Elm Court Reference (file name): PIC_4470

Direction: NW Date Taken: November 2019

Date Taken: November 2019

Date Taken: November 2019

Direction: NW

Date Taken: November 2019

AREA FORM



Photo 66) 23 Elm Court Reference (file name): PIC 4468



Photo 67) 24 Elm Court Reference (file name): PIC_4469

Date Taken: March 2021

Date Taken: March 2021

AREA FORM

NEW CASTLE TOWNWIDE AREA FORM

Fellows Court



Photo 68) 18 Fellows Court Reference (file name): PIC 9709



Photo 69) Streetscape of 18, 10, and 4 Fellows Court Reference (file name): PIC_9707

Date Taken: March 2021

Direction: SE

Date Taken: March 2021

AREA FORM

NEW CASTLE TOWNWIDE AREA FORM

Laurel Lane



Photo 70) 2 Laurel Lane Reference (file name): PIC 9550



Photo 71) 13 Laurel Lane Reference (file name): PIC_9526

Direction: W

Date Taken: March 2021

AREA FORM



Photo 72) 21 Laurel Lane Reference (file name): PIC_9528



Photo 73) 26 Laurel Lane Reference (file name): PIC_9548

Date Taken: March 2021

Direction: SE

Date Taken: March 2021

AREA FORM



Photo 74) 29 Laurel Lane Reference (file name): PIC_9529



Photo 75) 37 Laurel Lane Reference (file name): PIC_9531

Direction: NW

Direction: E

Date Taken: March 2021

Date Taken: March 2021

AREA FORM



Photo 76) 38 Laurel Lane Reference (file name): PIC 9545



Photo 77) 38 Laurel Lane – Garage/Storage Reference (file name): PIC_9545

NEW CASTLE TOWNWIDE AREA FORM



Photo 78) 47 Laurel Lane Reference (file name): PIC_9534



Photo 79) 53 Laurel Lane Reference (file name): PIC_9535

Direction: NE Date Taken: March 2021

Date Taken: March 2021



Photo 80) 63 Laurel Lane Reference (file name): PIC_9537



Photo 81) 66 Laurel Lane Reference (file name): PIC_9539

Direction: NW Date Taken: March 2021

Direction: NW

Date Taken: March 2021

AREA FORM



Photo 82) 66 Laurel Lane – Shed/Garage Reference (file name): PIC 9540



Photo 83) View south from south end of Laurel Lane with stone retain wall towards Birch Island (right) and Long Rock/Mill Island (left) with Hotel Wentworth in background

Direction: SE
Reference (file name): PIC 5291

Date Taken: January 2020

NEW CASTLE TOWNWIDE AREA FORM

Locke Road



Photo 84) 12 Locke Road Reference (file name): PIC 9577



Photo 85) 35 Locke Road Reference (file name): PIC 9575

Direction: W Date Taken: March 2021

NEW CASTLE TOWNWIDE AREA FORM



Photo 86) 46 Locke Road Reference (file name): PIC_9576

Direction: NE Date Taken: March 2021

NEW CASTLE TOWNWIDE AREA FORM

Main Mast Circle



Photo 87) 18 Main Mast Circle Reference (file name): PIC 9569



Photo 88) 41 Main Mast Circle Reference (file name): PIC_9570

Direction: E Date Taken: March 2021



Photo 89) 49 Main Mast Circle Reference (file name): PIC 5448



Photo 90) 71 Main Mast Circle Reference (file name): PIC_5453

Direction: E Date Taken: January 2020

Date Taken: March 2021

Direction: NW

Date Taken: March 2021

AREA FORM



Photo 91) 81 Main Mast Circle Reference (file name): PIC_9571



Photo 92) 90 Main Mast Circle Reference (file name): PIC_9567

NEW CASTLE TOWNWIDE AREA FORM



Photo 93) 91 Main Mast Circle Reference (file name): PIC_9574

Direction: SE Date Taken: March 2021

Date Taken: November 2019

Direction: SW

Date Taken: January 2020

AREA FORM

NEW CASTLE TOWNWIDE AREA FORM

Main Street



Photo 94) 8 Main Street Reference (file name): PIC 4529



Photo 95) 23 Main Street Reference (file name): PIC 5377



Photo 96) 26 Main Street Reference (file name): PIC_4525



Photo 97) 34 Main Street Reference (file name): PIC_4522

Direction: NE Date Taken: November 2019

Date Taken: November 2019

AREA FORM



Photo 98) 42 Main Street Reference (file name): PIC 4518



Photo 99) 49 Main Street Reference (file name): PIC_4440

NEW CASTLE TOWNWIDE AREA FORM



Photo 100) 52 Main Street Reference (file name): PIC 4517



Photo 101) 55 Main Street Reference (file name): PIC_9588

Direction: W Date Taken: March 2021

Date Taken: November 2019

Direction: N

Date Taken: March 2021

Date Taken: November 2019

AREA FORM



Photo 102) 55 Main Street – Garage Reference (file name): PIC 9589



Photo 103) Frost Cemetery, Main Street Reference (file name): PIC_4515

Direction: S

Date Taken: January 2020



Photo 104) 62 Main Street Reference (file name): PIC_4514



Photo 105) 65 Main Street Reference (file name): PIC_5382

NEW CASTLE TOWNWIDE AREA FORM



Photo 106) 70 Main Street Reference (file name): PIC 4846



Photo 107) 73 and 79 Main Street Reference (file name): PIC_4508

Direction: SE Date Taken: November 2019

Direction: SW

Date Taken: November 2019

AREA FORM



Photo 108) 74 Main Street Reference (file name): PIC 4511



Photo 109) 85 Main Street Reference (file name): PIC_4445

NEW CASTLE TOWNWIDE AREA FORM



Photo 110) 85 Main Street Reference (file name): IMG_5339

Direction: NW Date Taken: June 2021

NEW CASTLE TOWNWIDE AREA FORM



Photo 111) 90 Main Street Reference (file name): PIC_4841 Direction: NE Date Taken: November 2019



Photo 112) 91 Main Street Reference (file name): PIC 4586



Photo 113) 96 Main Street Reference (file name): PIC_4840

Direction: NE Date Taken: November 2019



Photo 114) 103 Main Street Reference (file name): PIC 4588



Photo 115) 104 Main Street Reference (file name): PIC_4839

Direction: NW Date Taken: November 2019



Photo 116) 107 Main Street Reference (file name): PIC 590



Photo 117) 108 Main Street Reference (file name): PIC_4835

Direction: NE Date Taken: November 2019



Photo 118) 111 Main Street Reference (file name): PIC 4591



Photo 119) 116 Main Street Reference (file name): PIC_4833

Direction: NE Date Taken: November 2019



Photo 120) 119 Main Street Reference (file name): PIC 4596



Photo 121) 120 Main Street Reference (file name): PIC_4831

Direction: N Date Taken: November 2019



Photo 122) 127 Main Street Reference (file name): PIC 4592



Photo 123) 127 and 133 Main Street Reference (file name): PIC_4599

Direction: E Date Taken: November 2019



Photo 124) 142 Main Street – Garage at cemetery Reference (file name): PIC 4829



Photo 125) 144 Main Street Reference (file name): PIC_4826

Direction: NE Date Taken: November 2019



Photo 126) 145 Main Street Reference (file name): PIC 4600



Photo 127) 152 Main Street Reference (file name): PIC_4825

Direction: NE Date Taken: November 2019

Date Taken: November 2019

AREA FORM



Photo 128) 155 Main Street Reference (file name): PIC 4602



Photo 129) 160 Main Street Reference (file name): PIC_4483

Direction: W

Date Taken: March 2021

AREA FORM

NEW CASTLE TOWNWIDE AREA FORM

Neals Lane



Photo 130) 10 Neals Lane Reference (file name): PIC 5528



Photo 131) 20 Neals Lane Reference (file name): PIC 9579

NEW CASTLE TOWNWIDE AREA FORM



Photo 132) 63 Neals Lane Reference (file name): PIC_5532

Direction: NE Date Taken: January 2020

NEW CASTLE TOWNWIDE AREA FORM

Ocean Road



Photo 133) 28 Ocean Road Reference (file name): PIC 9697



Photo 134) 40 Ocean Road Reference (file name): PIC 9688

Direction: NW Date Taken: March 2021

NEW CASTLE TOWNWIDE AREA FORM

Oliver Street



Photo 135) 3 Oliver Street Reference (file name): PIC_4706





Photo 136) 4 Oliver Street Reference (file name): PIC 4705

Direction: E
Date Taken: November 2019



Photo 137) 17 Oliver Street Reference (file name): PIC_4709



Photo 138) 23 Oliver Street Reference (file name): PIC_4710

Direction: NE Date Taken: November 2019



Photo 139) 26 Oliver Street Reference (file name): PIC_4744



Photo 140) 31 Oliver Street Reference (file name): PIC_4713

Direction: N Date Taken: November 2019

Direction: SW

AREA FORM

NEW CASTLE TOWNWIDE AREA FORM



Photo 141) 34 Oliver Street – Barn Reference (file name): PIC_4743



Photo 142) 41 Oliver Street Reference (file name): PIC_4715

Direction: NE Date Taken: November 2019

Direction: SW

Date Taken: November 2019

AREA FORM



Photo 143) 47 Oliver Street Reference (file name): PIC 4716



Photo 144) 56A (left) and 56 (right) Oliver Street Reference (file name): PIC_4775

NEW CASTLE TOWNWIDE AREA FORM



Photo 145) 56 Oliver Street – Barn/Workshop Reference (file name): PIC 4731



Photo 146) 56 Oliver Street – Garage and Shed Reference (file name): PIC 4732

Direction: S
Date Taken: November 2019

Date Taken: November 2019

NEW CASTLE TOWNWIDE AREA FORM



Photo 147) 57 Oliver Street Reference (file name): PIC_4719 Direction: W

Date Taken: November 2019

Date Taken: November 2019

Date Taken: November 2019

AREA FORM

NEW CASTLE TOWNWIDE AREA FORM

Piscataqua Street



Photo 148) 7 Piscataqua Street Reference (file name): PIC 4530



Photo 149) 15 Piscataqua Street Reference (file name): PIC_4532

NEW CASTLE TOWNWIDE AREA FORM



Photo 150) 22 Piscataqua Street Reference (file name): PIC_9727



Photo 151) 33 Piscataqua Street Reference (file name): PIC_4547

Direction: SW Date Taken: November 2019

NEW CASTLE TOWNWIDE AREA FORM



Photo 152) 36 Piscataqua Street Reference (file name): PIC 9728



Photo 153) 41 Piscataqua Street Reference (file name): PIC 4581

Direction: S Date Taken: November 2019

NEW CASTLE TOWNWIDE AREA FORM



Photo 154) 42 Piscataqua Street Reference (file name): PIC 9731



Photo 155) 50 (left) and 46 (right) Piscataqua Street Reference (file name): PIC_4584

Direction: NE Date Taken: November 2019

Direction: SW

AREA FORM



Photo 156) 47 Piscataqua Street Reference (file name): PIC 4580



Photo 157) 56 Piscataqua Street Reference (file name): PIC_4583

Direction: NE Date Taken: November 2019

NEW CASTLE TOWNWIDE AREA FORM



Photo 158) 63 (left) and 69 (right) Piscataqua Street Reference (file name): PIC 4451



Photo 159) 64 Piscataqua Street Reference (file name): PIC_4453

Direction: NW Date Taken: November 2019

Date Taken: November 2019



Photo 160) 73 Piscataqua Street Reference (file name): PIC 4455



Photo 161) 76 Piscataqua Street Reference (file name): PIC_4497

Direction: NE Date Taken: November 2019

NEW CASTLE TOWNWIDE AREA FORM



Photo 162) Piscataqua Street Piscataqua Street Wharf under Portsmouth Yacht Club, piers

Direction: E

Date Taken: November 2019

Reference (file name): PIC_4494 Date Taken: November 2019



Photo 163) 77 (left) and 85 (new, right) Piscataqua Street Reference (file name): PIC 4456



Photo 164) 87 Piscataqua Street Reference (file name): PIC 4457



Photo 165) 95 Piscataqua Street Reference (file name): PIC_4459

Direction: SW Date Taken: November 2019

Direction: SW

Date Taken: November 2019

AREA FORM



Photo 166) 107 Piscataqua Street Reference (file name): PIC 4461



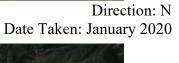
Photo 167) 115 (back) and 117 (front) Piscataqua Street Reference (file name): PIC_4472

NEW CASTLE TOWNWIDE AREA FORM

Pit Lane



Photo 168) 14 Pit Lane Reference (file name): PIC 5538



Date Taken: January 2020



Photo 169) Tarleton Cemetery, Pit Lane Reference (file name): PIC 5534

Date Taken: November 2019

AREA FORM

NEW CASTLE TOWNWIDE AREA FORM

Portsmouth Avenue



Photo 170) 5 Portsmouth Avenue Reference (file name): PIC 4627



Photo 171) 44 Portsmouth Avenue, Marvin Cemetery Reference (file name): PIC 4738

NEW CASTLE TOWNWIDE AREA FORM



Photo 172) 54 Portsmouth Avenue Reference (file name): PIC_4757



Photo 173) 57 Portsmouth Avenue Reference (file name): PIC_4632

Direction: SW Date Taken: November 2019



Photo 174) 73 Portsmouth Avenue Reference (file name): PIC 4635



Photo 175) 78 Portsmouth Avenue Reference (file name): PIC_4752

Direction: NE Date Taken: November 2019



Photo 176) 79 Portsmouth Avenue – Boathouse (associated house is 1986)

Reference (file name): PIC 9581

Date Taken: March 2021



Photo 177) 86 Portsmouth Avenue Reference (file name): PIC_4751

Direction: NE Date Taken: November 2019

NEW CASTLE TOWNWIDE AREA FORM



Photo 178) 93 Portsmouth Avenue Reference (file name): PIC 4639



Photo 179) 96 Portsmouth Avenue Reference (file name): PIC_4750

Direction: N Date Taken: November 2019

Date Taken: November 2019

NEW CASTLE TOWNWIDE AREA FORM



Photo 180) 101 Portsmouth Avenue Reference (file name): PIC 4653



Photo 181) 125 Portsmouth Avenue Reference (file name): PIC_4649

Direction: SW Date Taken: November 2019

NEW CASTLE TOWNWIDE AREA FORM



Photo 182) 134 Portsmouth Avenue Reference (file name): PIC 9525



Photo 183) 134 Portsmouth Avenue – Garage Reference (file name): PIC_4701

Direction: S Date Taken: November 2019

NEW CASTLE TOWNWIDE AREA FORM



Photo 184) 146 Portsmouth Avenue Reference (file name): PIC 4677



Photo 185) 147 Portsmouth Avenue Reference (file name): PIC_4651

Direction: SW Date Taken: November 2019

Date Taken: November 2019



Photo 186) 158 Portsmouth Avenue Reference (file name): PIC 4674





Photo 187) 161 Portsmouth Avenue Reference (file name): PIC_4653

Direction: S Date Taken: November 2019



Photo 188) 164 Portsmouth Avenue Reference (file name): PIC 4669





Photo 189) 169 Portsmouth Avenue Reference (file name): PIC_4655

Direction: SE Date Taken: November 2019



Photo 190) 183 Portsmouth Avenue Reference (file name): PIC 4658



Photo 191) 188 Portsmouth Avenue Reference (file name): PIC_4664

Direction: NW Date Taken: November 2019

NEW CASTLE TOWNWIDE AREA FORM



Photo 192) Riverside Cemetery which also shows 183 Portsmouth Avenue
Reference (file name): PIC_5260
Date Taken: January 2020



Photo 193) 320 Portsmouth Avenue Reference (file name): PIC_5257

Direction: NW Date Taken: January 2020

NEW CASTLE TOWNWIDE AREA FORM



Photo 194) 334 Portsmouth Avenue Reference (file name): PIC 5269



Photo 195) 350 Portsmouth Avenue Reference (file name): PIC_9519

Direction: N Date Taken: March 2021

NEW CASTLE TOWNWIDE AREA FORM



Photo 196) 358 Portsmouth Avenue Reference (file name): PIC 5267



Photo 197) 396 Portsmouth Avenue Reference (file name): PIC_9517

Direction: N Date Taken: March 2021

Date Taken: January 2020

NEW CASTLE TOWNWIDE AREA FORM

Ritson Street



Photo 198) 19 Ritson Street Reference (file name): PIC_5385 Direction: E Date Taken: January 2020

NEW CASTLE TOWNWIDE AREA FORM

River Road



Photo 199) 47 River Road Reference (file name): PIC_4772 Direction: S
Date Taken: November 2019

NEW CASTLE TOWNWIDE AREA FORM

Riverview Road



Photo 200) 20 Riverview Road Reference (file name): PIC 4699



Photo 201) 24 Riverview Road Reference (file name): PIC_9524

Direction: NE Date Taken: March 2021



Photo 202) 27 Riverview Road Reference (file name): PIC_4683





Photo 203) 33 Riverview Road Reference (file name): PIC_4686

Direction: SW Date Taken: November 2019



Photo 204) 34 Riverview Road Reference (file name): PIC 4695



Photo 205) 39 Riverview Road Reference (file name): PIC 4685

Direction: NW Date Taken: November 2019

NEW CASTLE TOWNWIDE AREA FORM

Salamander Lane



Photo 206) 24 Salamander Lane Reference (file name): PIC_4545 Direction: E Date Taken: November 2019

NEW CASTLE TOWNWIDE AREA FORM

Seabreeze Lane



Photo 207) 17 Seabreeze Lane Reference (file name): PIC 9700



Photo 208) 25 Seabreeze Lane Reference (file name): PIC_9699 Direction: NW Date Taken: March 2021

Date Taken: January 2020

Date Taken: March 2021

AREA FORM

NEW CASTLE TOWNWIDE AREA FORM

Shaw Circle



Photo 209) 25 Shaw Circle Reference (file name): PIC 5562



Photo 210) 45 Shaw Circle Reference (file name): PIC_9677

NEW CASTLE TOWNWIDE AREA FORM



Photo 211) 51 Shaw Circle Reference (file name): PIC_5568

Direction: SE Date Taken: January 2020

NEW CASTLE TOWNWIDE AREA FORM

Shore Lane



Photo 212) 14 Shore Lane Reference (file name): PIC_5249

Direction: E Date Taken: January 2020

NEW CASTLE TOWNWIDE AREA FORM

Spring Hill Road



Photo 213) 41 Spring Hill Road Reference (file name): PIC 9629



Photo 214) 48 Spring Hill Road Reference (file name): PIC_9634

Direction: NE Date Taken: March 2021

Date Taken: March 2021



Photo 215) 59 Spring Hill Road Reference (file name): PIC_5698



Photo 216) 81 Spring Hill Road Reference (file name): PIC_9630

Direction: SW Date Taken: March 2021

NEW CASTLE TOWNWIDE AREA FORM



Photo 217) 97 Spring Hill Road Reference (file name): PIC_9632



Photo 218) 102 Spring Hill Road Reference (file name): PIC_5705

Direction: NE Date Taken: January 2020

Date Taken: March 2021

NEW CASTLE TOWNWIDE AREA FORM

Steamboat Lane



Photo 219) 1 Steamboat Lane boathouse Reference (file name): PIC_4571



Photo 220) 12 Steamboat Lane Reference (file name): PIC_4560

Direction: S Date Taken: November 2019

Date Taken: November 2019

Direction: E

AREA FORM



Photo 221) 17 Steamboat Lane Reference (file name): PIC 4559



Photo 222) 24 Steamboat Lane Reference (file name): PIC_4576

Direction: E Date Taken: November 2019

NEW CASTLE TOWNWIDE AREA FORM

Sullivan Lane



Photo 223) Fort Constitution Battery Elon Farnsworth and Fire Control Tower
Reference (file name): PIC_9716
Date Taken: March 2021

Tarbell Lane



Photo 224) 36 Tarbell Lane Reference (file name): PIC_4678 Direction: N
Date Taken: November 2019

Date Taken: March 2021

Date Taken: January 2020

AREA FORM

NEW CASTLE TOWNWIDE AREA FORM

Vennards Court



Photo 225) 14 Vennards Court Reference (file name): PIC_9740



Photo 226) The Vernnard Field Cemetery, 21 Vennards Court Reference (file name): PIC 5509

NEW CASTLE TOWNWIDE AREA FORM



Photo 227) 29 Vennards Court Reference (file name): PIC _5507



Photo 228) 40 Vennards Court Reference (file name): PIC_9737

Direction: NW Date Taken: March 2021

Date Taken: January 2020

NEW CASTLE TOWNWIDE AREA FORM



Photo 229) 40 Vennards Court – Garage Reference (file name): PIC_9737

Direction: SW Date Taken: March 2021

NEW CASTLE TOWNWIDE AREA FORM

Walbach Street



Photo 230) 3 Walbach Street Reference (file name): PIC 4520



Photo 231) 12 Walbach Street Reference (file name): PIC 4438

Direction: SE Date Taken: November 2019

NEW CASTLE TOWNWIDE AREA FORM



Photo 232) 19 Walbach Street Reference (file name): PIC_9724



Photo 233) 33 Walbach Street Reference (file name): IMG_5344

Direction: NE Date Taken: June 2021

Date Taken: March 2021



Photo 234) 40 Walbach Street Reference (file name): PIC_4436



Photo 235) 50 Walbach Street Reference (file name): PIC_4435

Direction: SW Date Taken: November 2019

NEW CASTLE TOWNWIDE AREA FORM



Photo 236) 61 Walbach Street Reference (file name): PIC_4432

Direction: NW

Date Taken: November 2019

NEW CASTLE TOWNWIDE AREA FORM

Walton Road



Photo 237) 5 Walton Road Reference (file name): PIC 5392



Photo 238) 17 Walton Road Reference (file name): PIC_9552

Direction: E Date Taken: March 2021



Photo 239) 22 Walton Road Reference (file name): PIC 5396



Photo 240) 29 Walton Road Reference (file name): PIC_5421

Direction: NE Date Taken: January 2020

NEW CASTLE TOWNWIDE AREA FORM



Photo 241) 57 Walton Road Reference (file name): PIC_5422



Photo 242) 69 Walton Road Reference (file name): PIC_9553

Direction: SE Date Taken: March 2021

Date Taken: January 2020

NEW CASTLE TOWNWIDE AREA FORM



Photo 243) 75 Walton Road Reference (file name): PIC_5425



Photo 244) 89 Walton Road Reference (file name): PIC_5428

Direction: NE Date Taken: January 2020

Date Taken: January 2020

Date Taken: January 2020

Date Taken: January 2020

AREA FORM



Photo 245) 110 Walton Road Reference (file name): PIC_5493



Photo 246) 111 Walton Road Reference (file name): PIC 5429

NEW CASTLE TOWNWIDE AREA FORM



Photo 247) 115 Walton Road Reference (file name): PIC 9557



Photo 248) 137 Walton Road Reference (file name): PIC_5458

Direction: S Date Taken: January 2020

Date Taken: March 2021



Photo 249) 159 Walton Road Reference (file name): PIC 9559



Photo 250) 166 Walton Road Reference (file name): PIC_5468

Direction: NW Date Taken: January 2020

NEW CASTLE TOWNWIDE AREA FORM



Photo 251) 172 Walton Road Reference (file name): PIC_9563



Photo 252) 180 Walton Road Reference (file name): PIC_9562

Direction: S
Date Taken: March 2021

Date Taken: March 2021

Date Taken: November 2019

AREA FORM

NEW CASTLE TOWNWIDE AREA FORM

Wentworth Road



Photo 253) 16 and 12 Wentworth Road Reference (file name): PIC 4428



Photo 254) 20 Wentworth Road Reference (file name): PIC_4429



Photo 255) 24 Wentworth Road Reference (file name): PIC 4426



Photo 256) 34 Wentworth Road Reference (file name): PIC_9686

Direction: NW Date Taken: March 2021

NEW CASTLE TOWNWIDE AREA FORM



Photo 257) 39 Wentworth Road Reference (file name): PIC_9722



Photo 258) 55 Wentworth Road Reference (file name): PIC_9712

Direction: SE Date Taken: March 2021

Date Taken: March 2021



Photo 259) 85 Wentworth Road Reference (file name): PIC 5551



Photo 260) 86 Wentworth Road Reference (file name): PIC 9685

Direction: NW Date Taken: March 2021

NEW CASTLE TOWNWIDE AREA FORM



Photo 261) 91 Wentworth Road Reference (file name): PIC 5555



Photo 262) 118 Wentworth Road Reference (file name): PIC_9683

Direction: NW Date Taken: March 2021

Direction: NW

AREA FORM



Photo 263) 153 Wentworth Road Reference (file name): PIC 9680



Photo 264) 160 Wentworth Road Reference (file name): PIC_5691

Direction: SW Date Taken: January 2020

Date Taken: January 2020

Date Taken: January 2020

AREA FORM



Photo 265) 161 Wentworth Road Reference (file name): PIC_5572



Photo 266) 170 Wentworth Road Reference (file name): PIC_5688

NEW CASTLE TOWNWIDE AREA FORM



Photo 267) 174 Wentworth Road Reference (file name): PIC_5692



Photo 268) 175 Wentworth Road Reference (file name): PIC_5573

Direction: SE Date Taken: January 2020

Date Taken: January 2020

NEW CASTLE TOWNWIDE AREA FORM



Photo 269) 183 Wentworth Road Reference (file name): PIC_5574



Photo 270) 212 Wentworth Road Reference (file name): PIC_5682

Direction: SW Date Taken: January 2020



Photo 271) 218 Wentworth Road Reference (file name): PIC 5680



Photo 272) 224 Wentworth Road Reference (file name): PIC_5678

Direction: SW Date Taken: January 2020

NEW CASTLE TOWNWIDE AREA FORM



Photo 273) 238 Wentworth Road Reference (file name): PIC_9656



Photo 274) 250 Wentworth Road Reference (file name): PIC_5674

Direction: NW Date Taken: January 2020

Date Taken: March 2021

NEW CASTLE TOWNWIDE AREA FORM



Photo 275) 252 Wentworth Road Reference (file name): PIC 5673



Photo 276) 258 Wentworth Road Reference (file name): PIC_9654

Direction: W Date Taken: March 2021

NEW CASTLE TOWNWIDE AREA FORM



Photo 277) 266 Wentworth Road Reference (file name): PIC 9653



Photo 278) 301 Wentworth Road Reference (file name): PIC_5607

Direction: SE Date Taken: January 2020

Date Taken: March 2021

NEW CASTLE TOWNWIDE AREA FORM



Photo 279) 314 Wentworth Road Reference (file name): PIC_5663



Photo 280) 372 Wentworth Road Reference (file name): PIC_5719

Direction: N Date Taken: January 2020

Date Taken: January 2020

Direction: NE

Date Taken: March 2021

AREA FORM



Photo 281) 410 Wentworth Road Reference (file name): PIC 5718



Photo 282) 588 Wentworth Road, Wentworth Hotel Reference (file name): PIC 9590

Date Taken: March 2021

AREA FORM

New Castle Townwide Area Form



Photo 283) 588 Wentworth Road, Wentworth Hotel Reference (file name): PIC _9597

NEW CASTLE TOWNWIDE AREA FORM

Wild Rose Lane



Photo 284) 9 Wild Rose Lane Reference (file name): PIC_5610



Photo 285) 56 Wild Rose Lane – Cabin (associated house is 1990) Reference (file name): PIC 5654

Direction: W Date Taken: January 2020

Date Taken: March 2021

Date Taken: January 2020

AREA FORM



Photo 286) 75 Wild Rose Lane Reference (file name): PIC 9636



Photo 287) 92 Wild Rose Lane Reference (file name): PIC_5647



Photo 288) 136 Wild Rose Lane Reference (file name): PIC 5643



Photo 289) 149 Wild Rose Lane Reference (file name): PIC 5624

Direction: E Date Taken: January 2020

NEW CASTLE TOWNWIDE AREA FORM



Photo 290) 149 Wild Rose Lane garage Reference (file name): PIC 5623



Photo 291) 174 Wild Rose Lane Reference (file name): PIC_5636

Direction: S
Date Taken: January 2020

NEW CASTLE TOWNWIDE AREA FORM



Photo 292) 204 Wild Rose Lane Reference (file name): PIC 9642



Photo 293) Fort Stark Reference (file name): PIC_9639

Direction: SE Date Taken: March 2021

Direction: W

Date Taken: March 2021